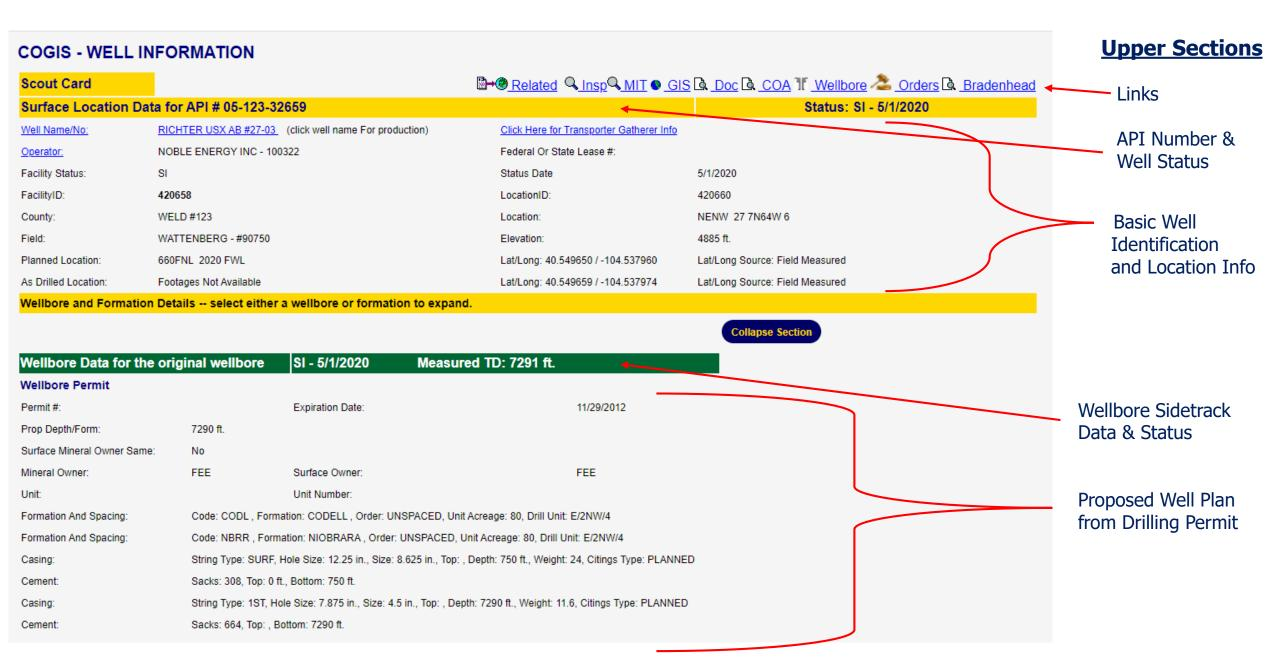
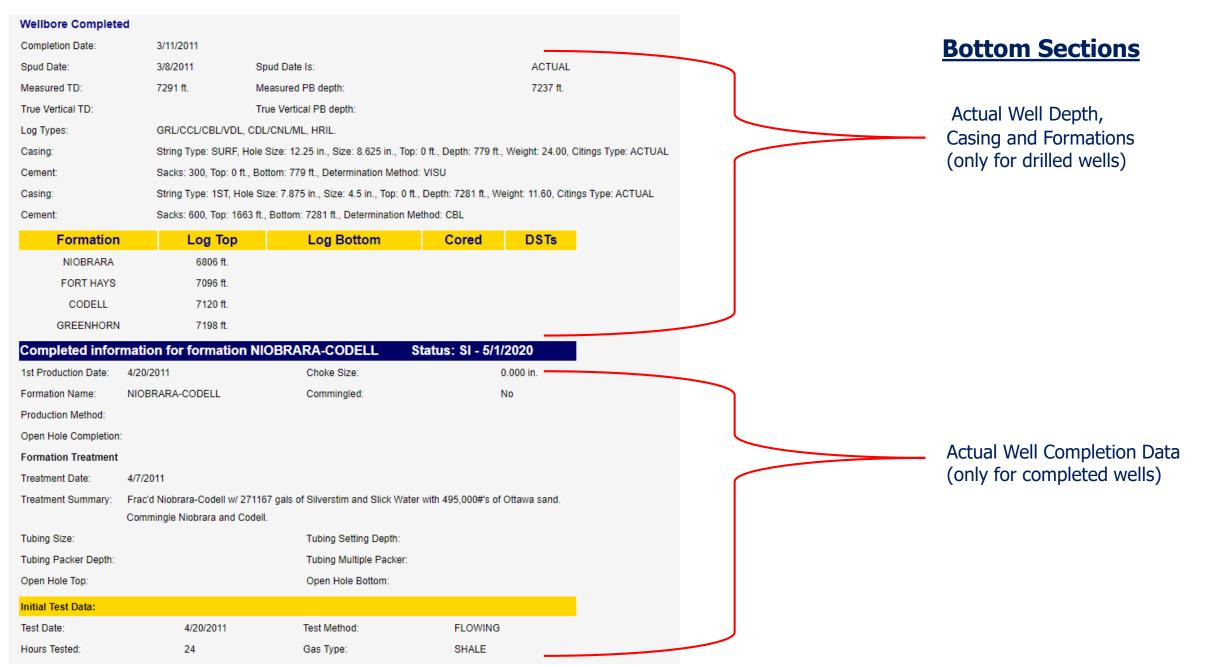
# Scout Card: Well & Approved Permit Data Summary



# **Scout Card: Well & Approved Permit Data Summary**



## How To Find Information On The Scout Card

Other than the displayed information directly on the Scout Card, there is additional information that can be accessed from various links on the Scout Card.

COGIS - WELL IN	FORMATION		1	2 3
Scout Card			Related Insp MIT	GIS COA IF Wellbore 2 Orders & Bradenhead
Surface Location Da	ta for API # 05-123-35555			Status: PA - 4/15/2020
Well Name/No: 4	Detterer FD #25-7D clic	k well name For production)	Click Here for Transporter Ga	atherer Info 7
Operator: 5	GREAT WESTERN OPER	ATING COMPANY LLC - 101	10 Federal Or State Lease #:	
Facility Status:	PA		Status Date	4/15/2020
FacilityID:	428870		LocationID:	428879
County:	WELD #123		Location:	NWNE 25 6N67W 6
Field:	WATTENBERG - #90750		Elevation:	4744 ft.
Planned Location:	136FNL 2408 FEL		Lat/Long: 40.464939 / -104.8	41169 Lat/Long Source: Field Measured
As Drilled Location:	Footages Not Available		Lat/Long: 40.464951 / -104.8	41221 Lat/Long Source: Field Measured
Frac Focus				
Chemical Disclosure Registry	Job Date: 12/31/2012		Reported: 1/21/2013	
	Job End Date: 12/31/2012	2	Days to report: 21	
Wellbore and Formation	n Details select either a wellbo	re or formation to expa	nd.	
				Expand Section
Wellbore #00	Status: PA - 4/15/2020	Measured TD: 750	0 ft. Vertical TD: 7262 ft.	<b></b>
Formation CODL	Status: CM - 2/7/2018	Log Top: 7319 ft.	Interval Bottom: 7334 ft.	
Formation NB-CD	Status: AB - 4/15/2020	Log Top: 7010 ft.	Interval Bottom: 7334 ft.	



This link will display a list of documents for the inspections done for this well. View a document by clicking the blue <u>Doc #</u>.

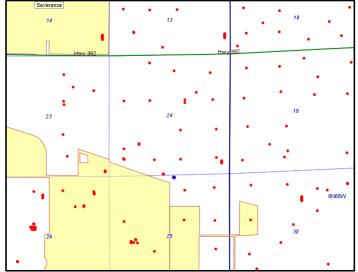
#### You requested: Inspection Information

Facility name: 428870

	Inspection Search Results - 6 record(s) returned.											
Inspection Date	Doc #	Location ID	Overall I.R. Pass/Fail	Overall F.R. Pass/Fail	C.A. Count	C.A. Response						
7/28/2020	<u>679603127</u>	428879										
1/23/2020	<u>679602224</u>	428879			1	1						
12/23/2019	<u>679602052</u>	428879			1	1						
11/14/2019	<u>679601916</u>	428879			9	9						
4/25/2019	<u>696300145</u>	428879			6	6						
8/15/2013	<u>668701010</u>	428879	Р									

# 2 <u>GIS</u>

This link will open the interactive map with the subject well centered in the screen view. The well should be a dark blue spot as opposed to the red dots representing the other wells.





This link will open a list of all the documents in the file for this well. To view a document, click the blue <u>Download</u> link. Clicking the blue Document Identifier or Date links will change the search.

Toggle a column header to sort by heading type.

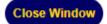
Document Identifier	<u>Class</u>	Document Number	Document Name	<u>File Size (KB)</u>	Date	Download
<u>12335555</u>	Wells	400283591	FORM 2 SUBMITTED	111638	<u>4/16/2012</u>	Download
<u>12335555</u>	Wells	400266386	ТОРО МАР	94919	<u>4/16/2012</u>	Download
<u>12335555</u>	Wells	400269557	DEVIATED DRILLING PLAN	142388	<u>4/16/2012</u>	Download
<u>12335555</u>	Wells	400269558	WELL LOCATION PLAT	402206	<u>4/16/2012</u>	Download
<u>12335555</u>	Wells	400269559	DIRECTIONAL DATA	22844	<u>4/16/2012</u>	Download
<u>12335555</u>	Wells	400269809	MINERAL LEASE MAP	456373	<u>4/16/2012</u>	Download

### Well Name/No:

This link will open a pop-up window which lists a history of name changes for the well.

### **Facility Name History**

Well Name	Effective Date	Termination Date
Detterer FD 25-7D	10/8/2013	N/A
Detterer FD 25-7D	4/16/2012	10/8/2013



## 5 Operator:

This link will open a pop-up window which lists a history of operator changes for the well. In this example, there has only been one operator for the well.

### **Operator History**

Operator	Effective Date	Termination Date
GREAT WESTERN OPERATING COMPANY LLC	4/16/2012	N/A

### **Close Window**



Clicking the well name will open the production report for this <u>well</u>. The well production data goes back to 1999. Production history prior to 1999 is available by <u>lease</u> in production books that can be viewed in the COGCC public room of the Denver office at 1120 Lincoln Street, Room 801.

Note that the blue numbers are for <u>gas</u> production and the black numbers are for <u>oil</u> production.

<b>Production</b>	Data						
API #:	Facility Name/Number:	Operator Name:	Operator #:	Location:	Field:	Field Code:	
05-123-35555	Detterer FD-25-7D	GREAT WESTERN OPERATING COMPANY LLC	10110	NWNE 25 6N 67W 6	WATTENBERG	90750	

Export Production to Excel Close Window

#### Toggle First of Month column to sort report by date.

<u>First of</u> <u>Month</u>	Days Produced	Well Status	API County	API Sequence	API Sidetrack	Formation	BOM Inventory	Oil Produced	Oil Sold	Oil Adjustment	EOM Inventory	Oil Gravity	Gas Produced	Gas Flared	Gas Used	Gas Shrinkage	Gas Sold	Gas BTU	Gas Tubing Pressure	Gas Casing Pressure	Water Volume	Water Tubing Pressure	Water Casing Pressure	Water Disp Code
9/1/2017	13	PR	123	35555	00	NIOBRARA- CODELL	141	9			150		18				18	1359						
8/1/2017	12	PR	123	35555	00	NIOBRARA- CODELL	114	27			141		20				20	1360			4			м
7/1/2017	0	SI	123	35555	00	NIOBRARA- CODELL	114				114													
6/1/2017	0	SI	123	35555	00	NIOBRARA- CODELL	114				114													
5/1/2017	6	PR	123	35555	00	NIOBRARA- CODELL	53	57		4	114		119				119	1369			5			м
4/1/2017	0	SI	123	35555	00	NIOBRARA- CODELL	54			-1	53													
3/1/2017	15	PR	123	35555	00	NIOBRARA- CODELL	197	61	204		54	46	91				91	1346			33			м
2/1/2017	12	PR	123	35555	00	NIOBRARA- CODELL	97	100			197		146				146	1345			23			м
1/1/2017	12	PR	123	35555	00	NIOBRARA- CODELL	55	42			97		238				238	1227			20			м

### Click Here for Transporter Gatherer Info

This link will open a pop-up window detailing the transporter gatherer companies associated with the well.

#### API Number: 12335555

#### Displaying 1 - 2 of 2 Records.

Product Type	Operation Type	Transporter Num	Company Name	Term Date
GAS	GATHERER	47121	KERR MCGEE GATHERING LLC	N/A
OIL	TRANSPORTER	10512	ROSE ROCK MIDSTREAM FIELD SERVICES LLC	N/A

6